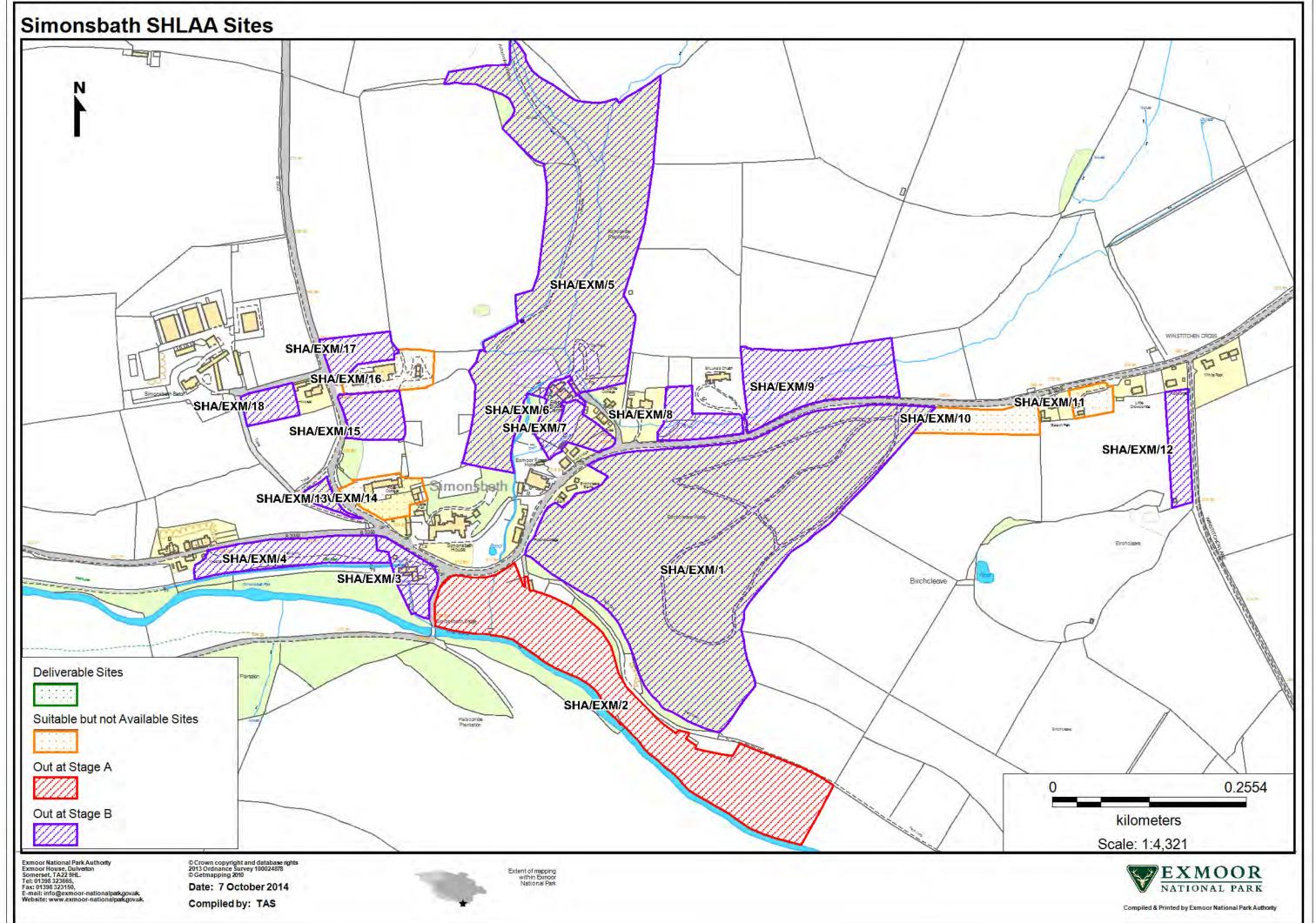
EXMOOR NATIONAL PARK STRATEGIC HOUSING LAND AVAILABILITY ASSESSMENT

PART 3 - SITE MAPS

Exmoor National Park Authority

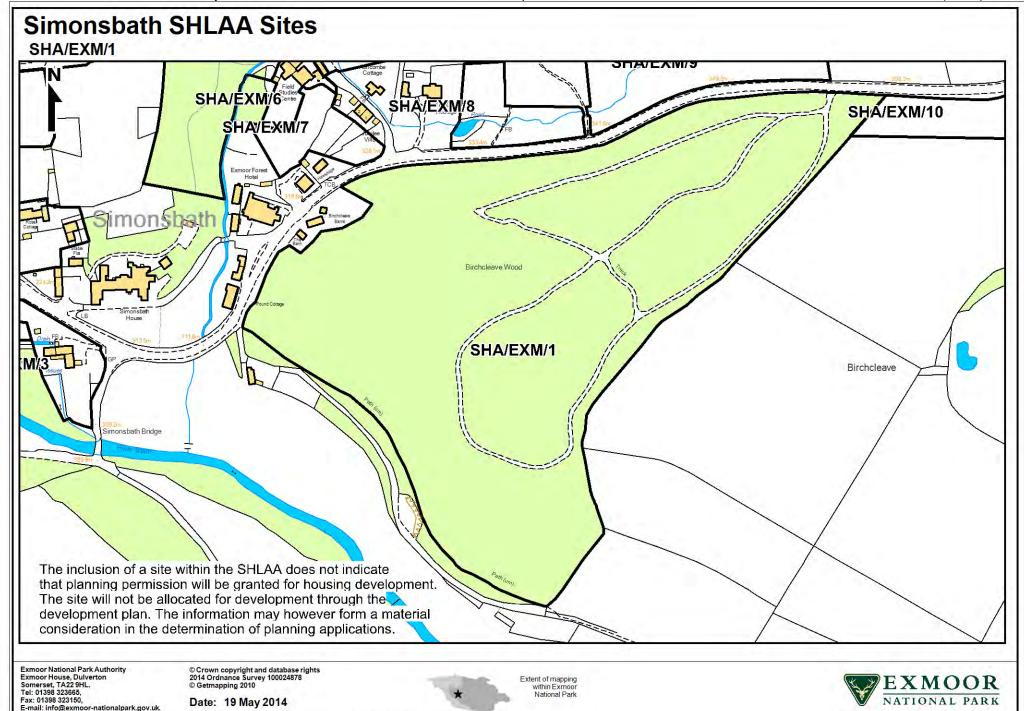
December 2014



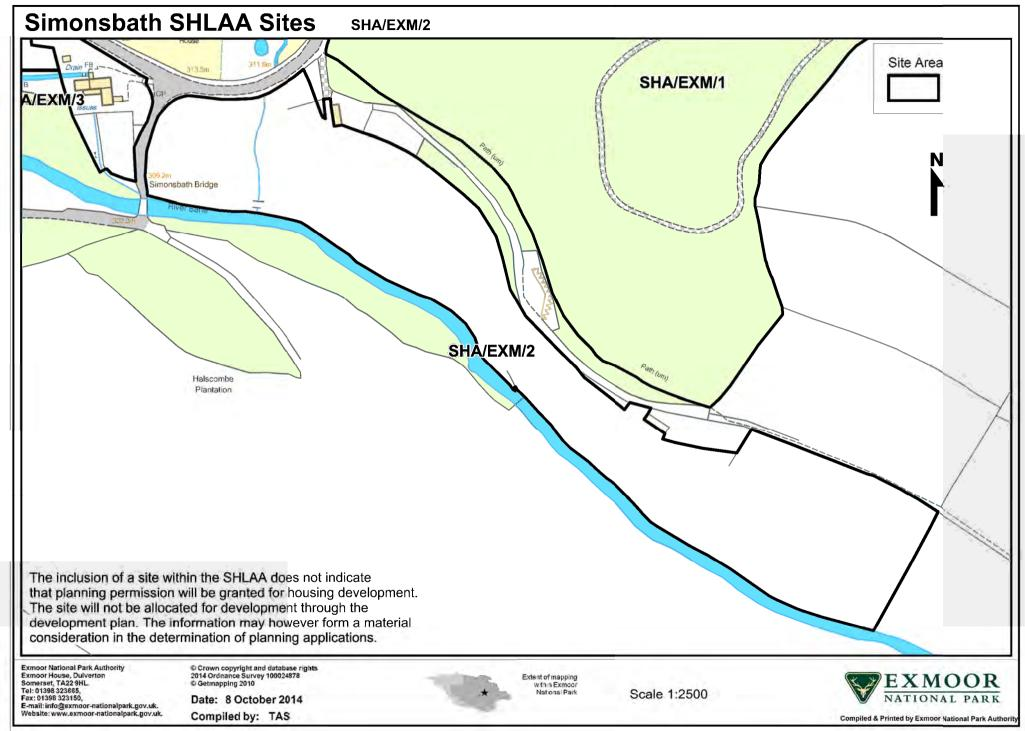
Website: www.exmoor-nationalpark.gov.uk.

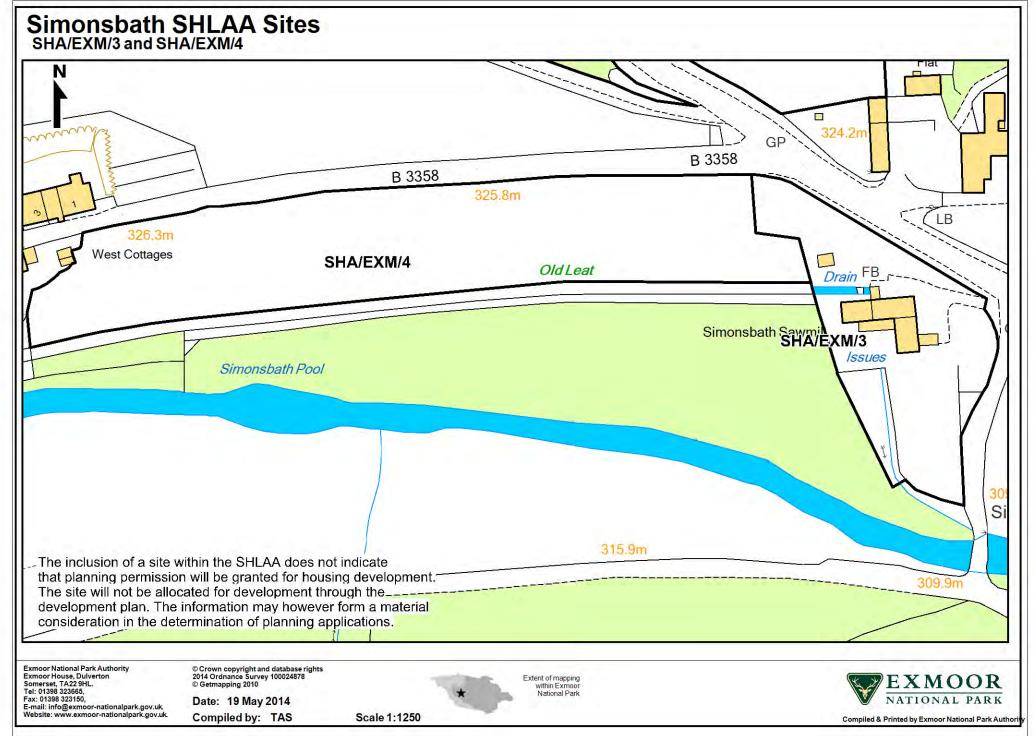
Compiled by: TAS

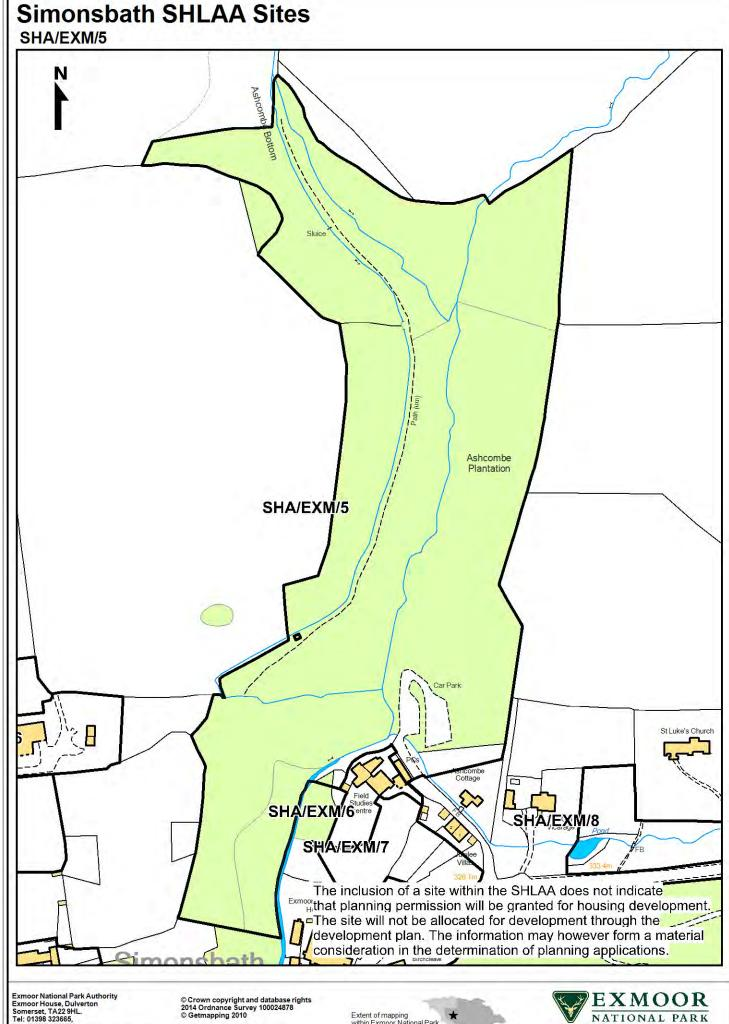
Compiled & Printed by Exmoor National Park Authorit



Scale 1:3164



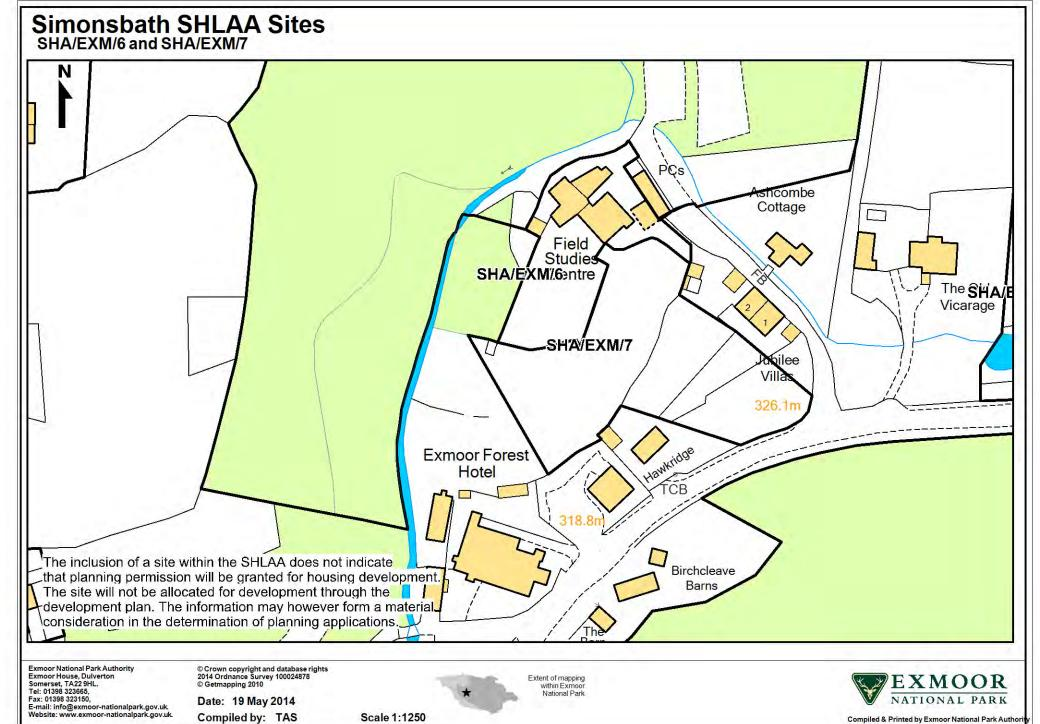




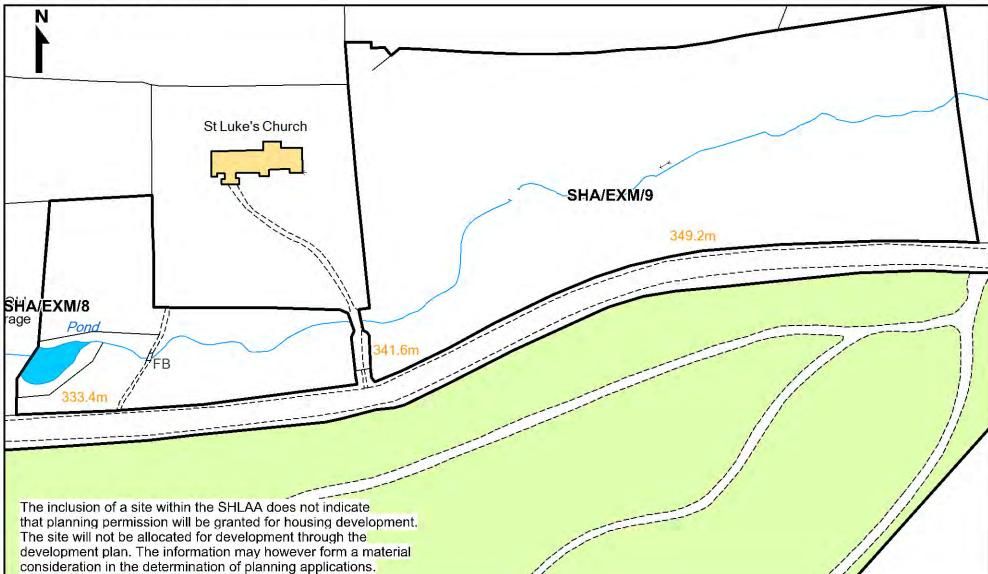
Exmoor National Park Authority
Exmoor House, Dulverton
Somerset, TA22 9HL.
Tel: 01398 323665,
Fax: 01398 323160,
E-mail: info@exmoor-nationalpark.gov.uk
Website: www.exmoor-nationalpark.gov.uk

Date: 19 May 2014 Compiled by: TAS

Compiled & Printed by Exmoor National Park Authority



Simonsbath SHLAA Sites SHA/EXM/8 and SHA/EXM/9



Exmoor National Park Authority
Exmoor House, Dulverton
Somerset, TA22 9HL.
Tel: 01398 323656,
Fax: 01398 323160,
E-mail: info@exmoor-nationalpark.gov.uk
Website: www.exmoor-nationalpark.gov.uk

© Crown copyright and database rights 2014 Ordnance Survey 100024878 © Getmapping 2010

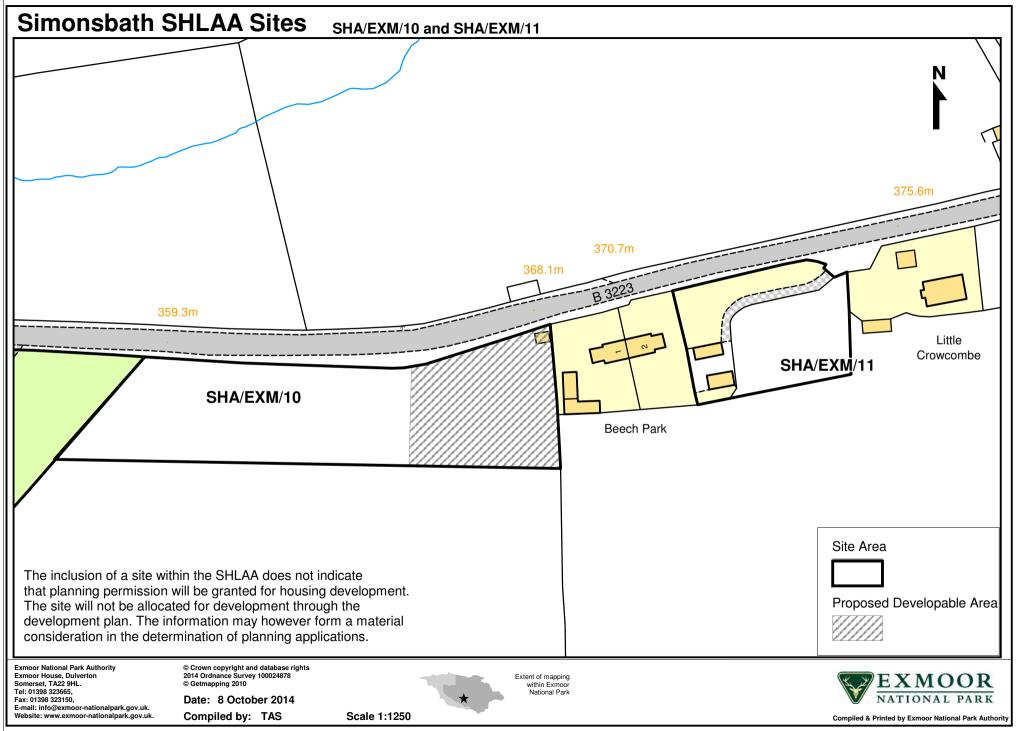
Date: 19 May 2014 Compiled by: TAS

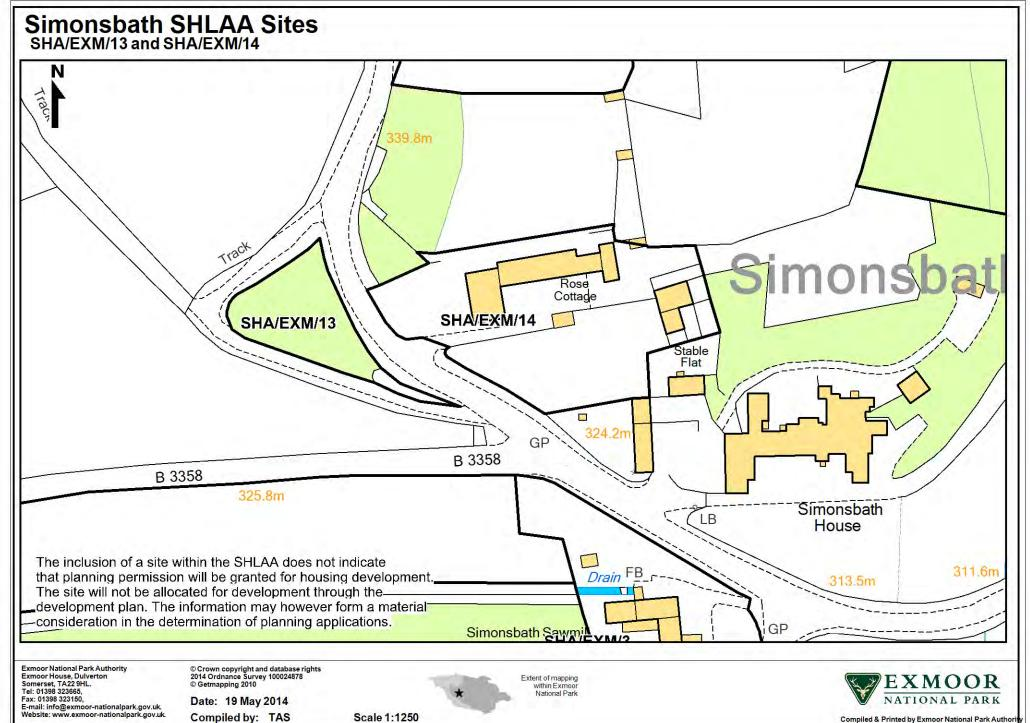
Scale 1:1250

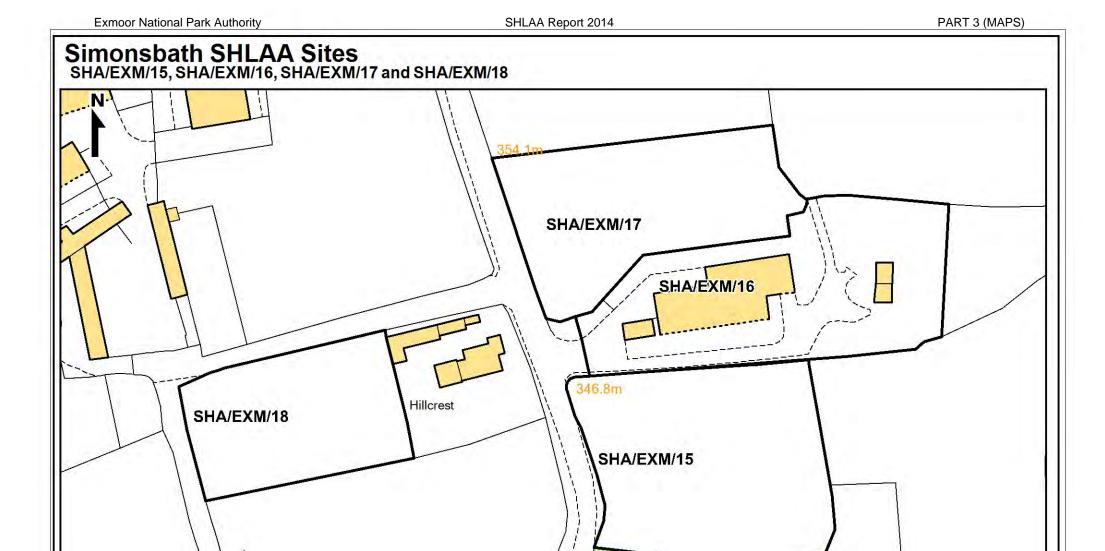




Compiled & Printed by Exmoor National Park Authorit







The inclusion of a site within the SHLAA does not indicate that planning permission will be granted for housing development. The site will not be allocated for development through the development plan. The information may however form a material consideration in the determination of planning applications.

Exmoor National Park Authority
Exmoor House, Dulverton
Somerset, TA22 9HL.
Tel: 01398 323665,
Fax: 01398 323150,
E-mail: info@exmoor-nationalpark.gov.uk.

Website: www.exmoor-nationalpark.gov.uk.

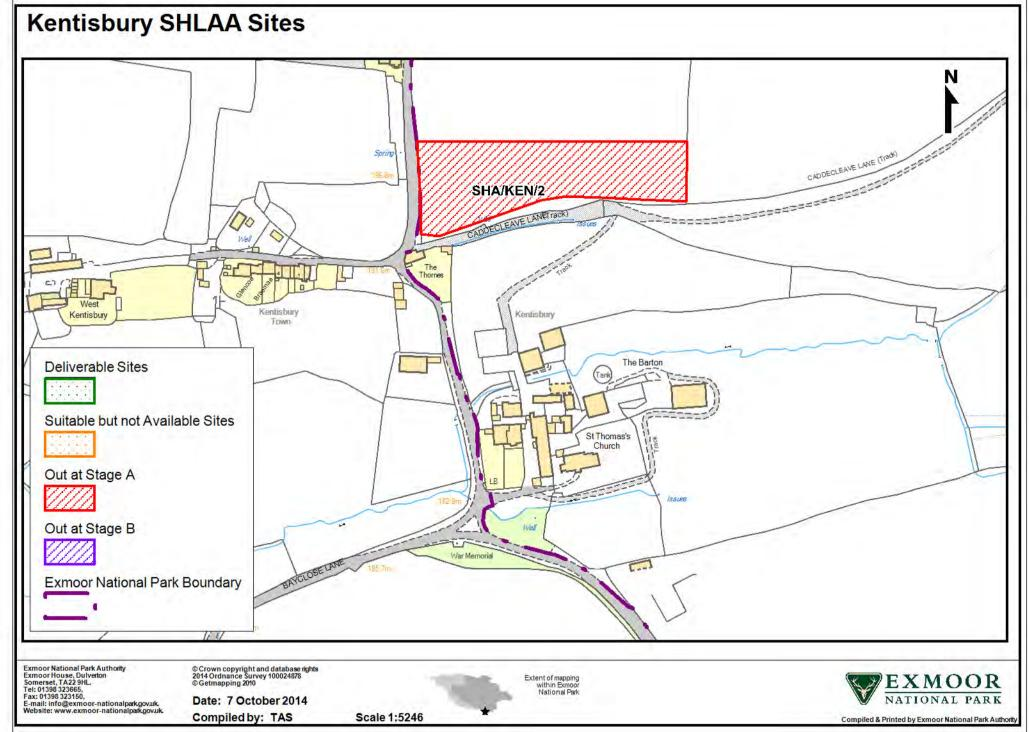
© Crown copyright and database rights 2014 Ordnance Survey 100024878 © Getmapping 2010

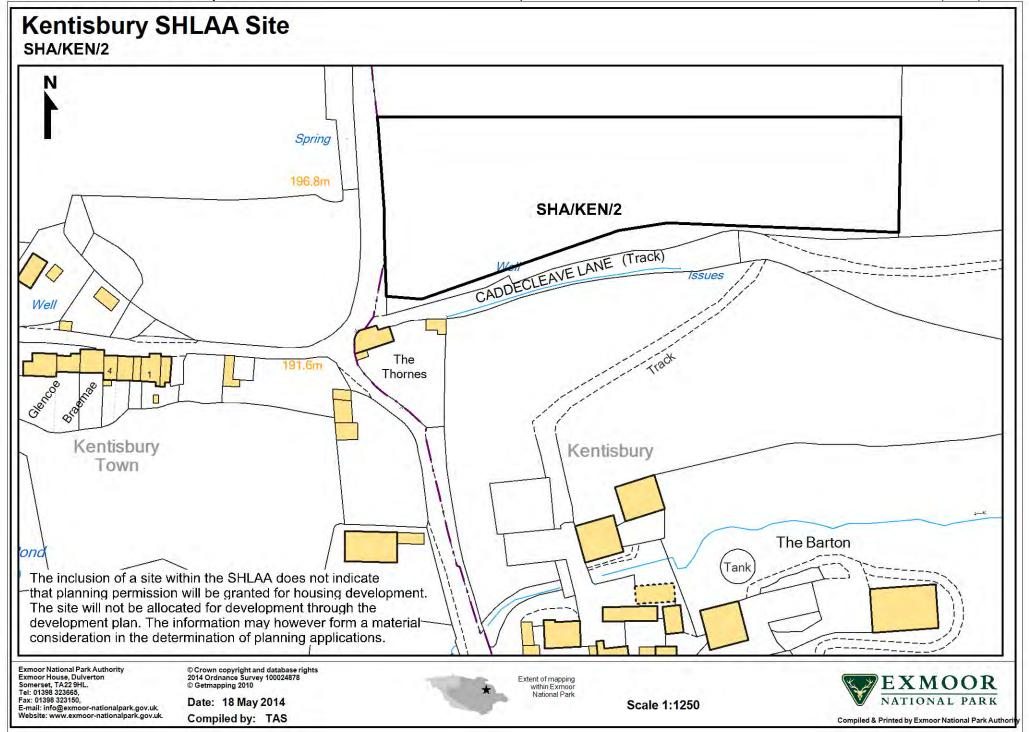
Date: 19 May 2014 Compiled by: TAS 1

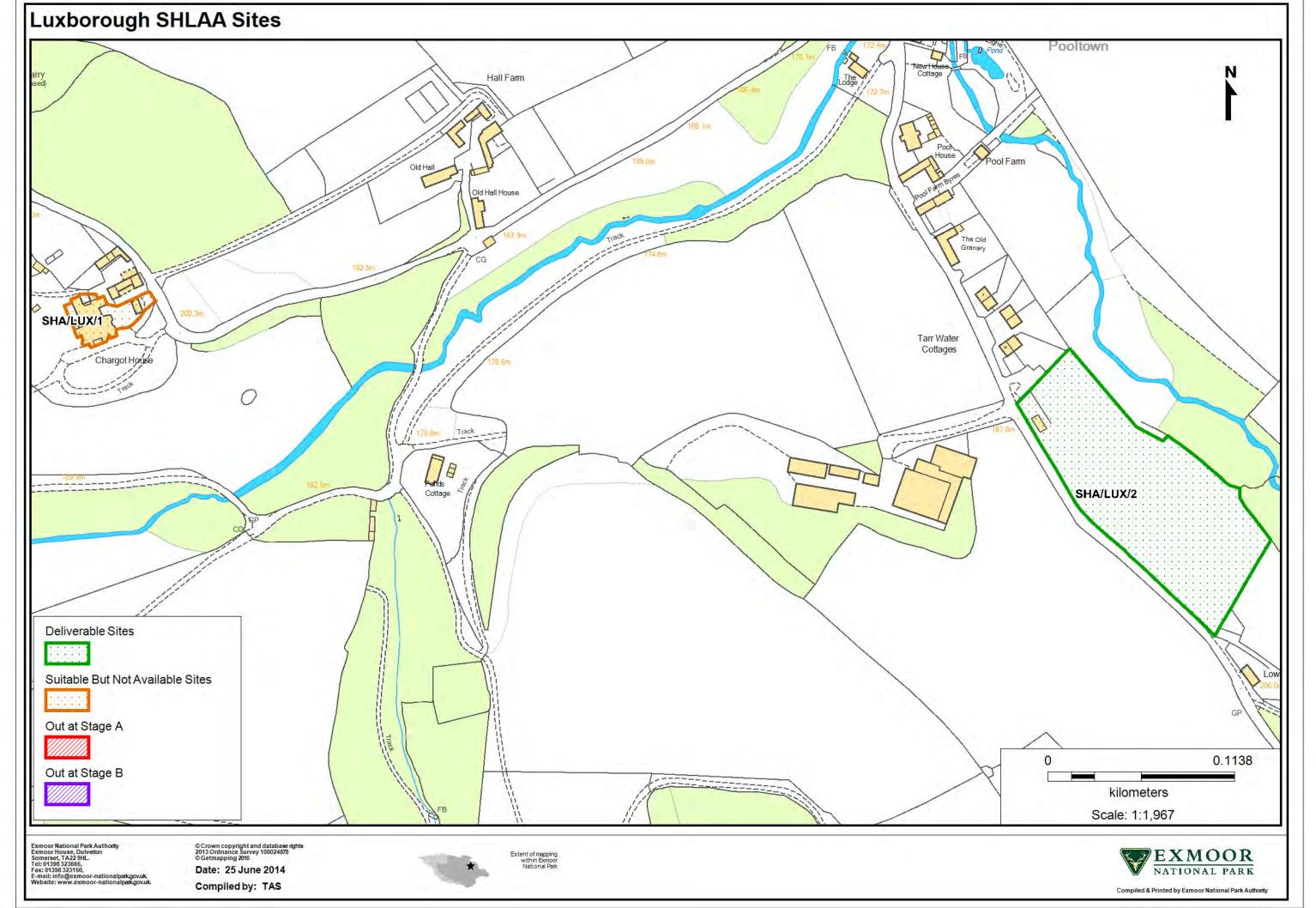
Scale 1:1250

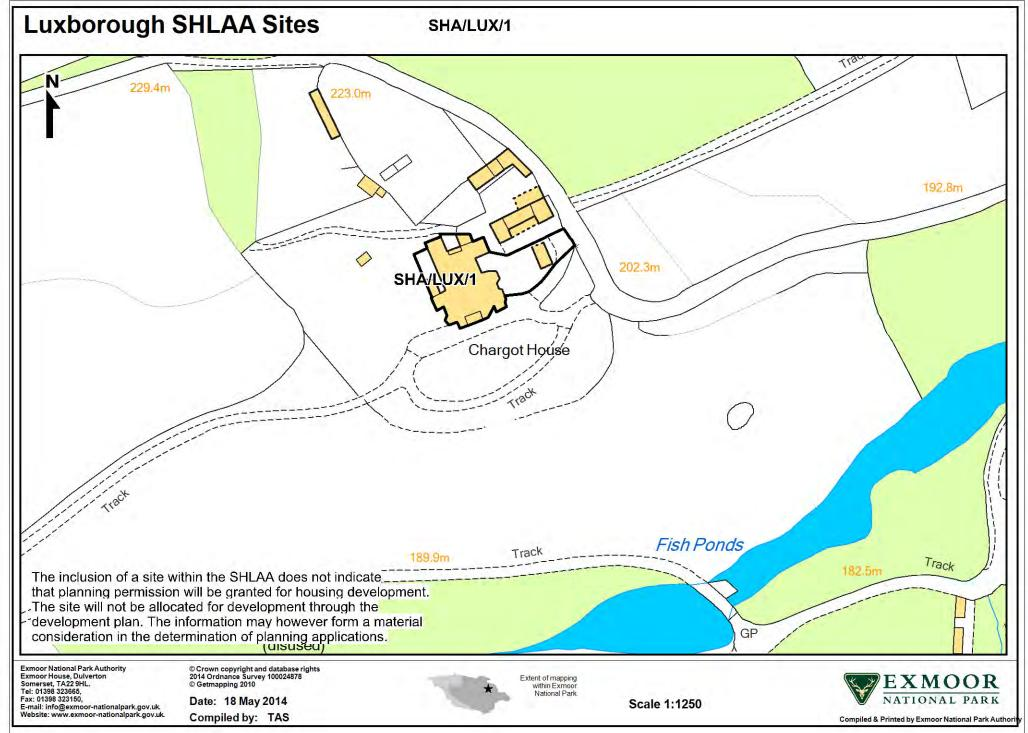
Extent of mapping within Exmoor National Park

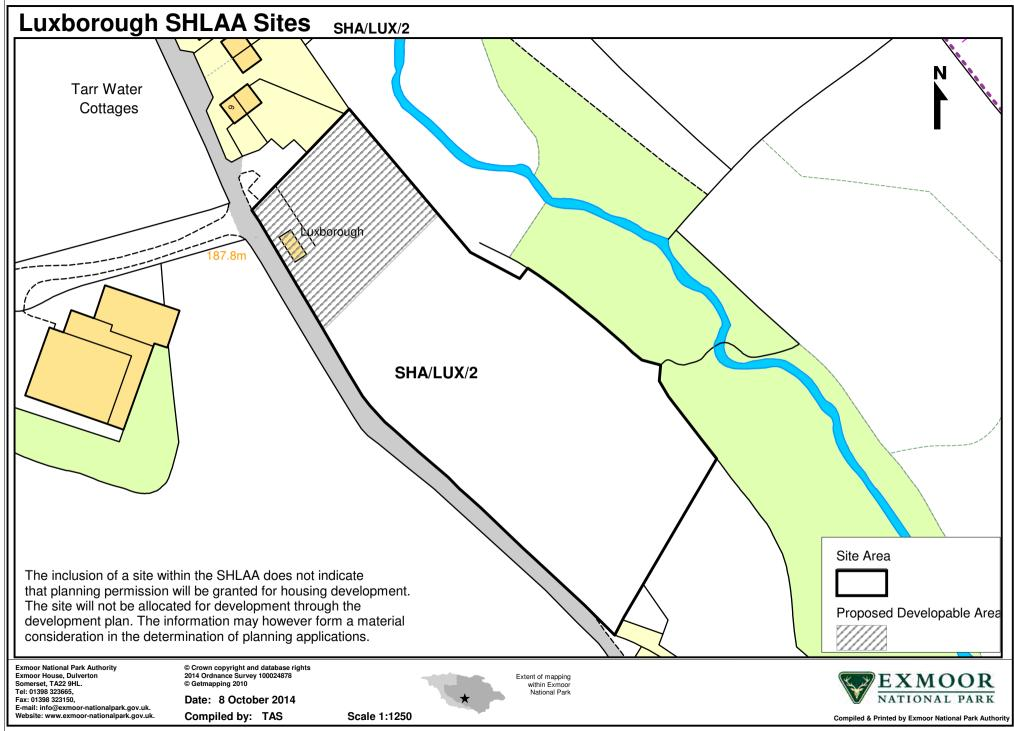






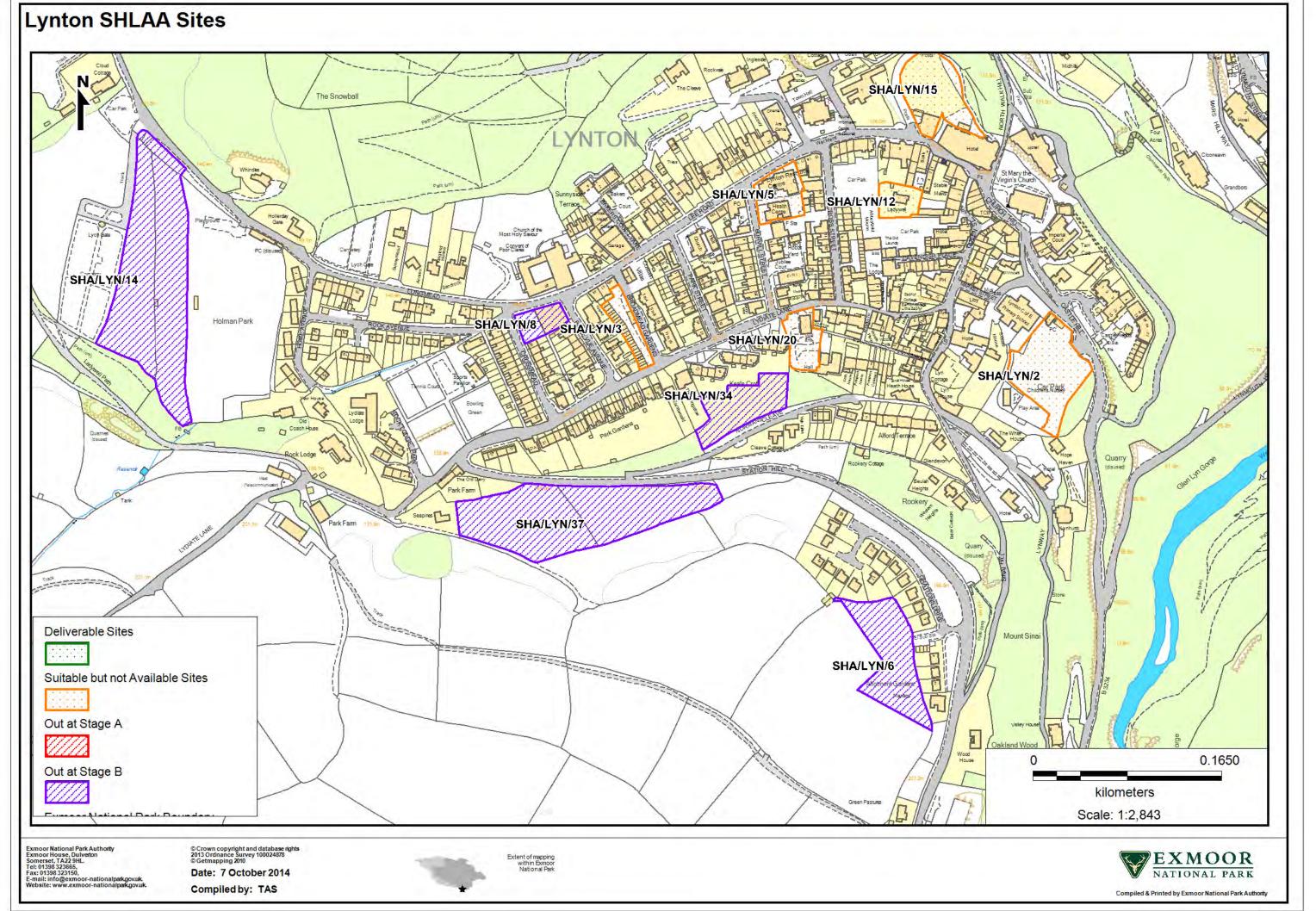


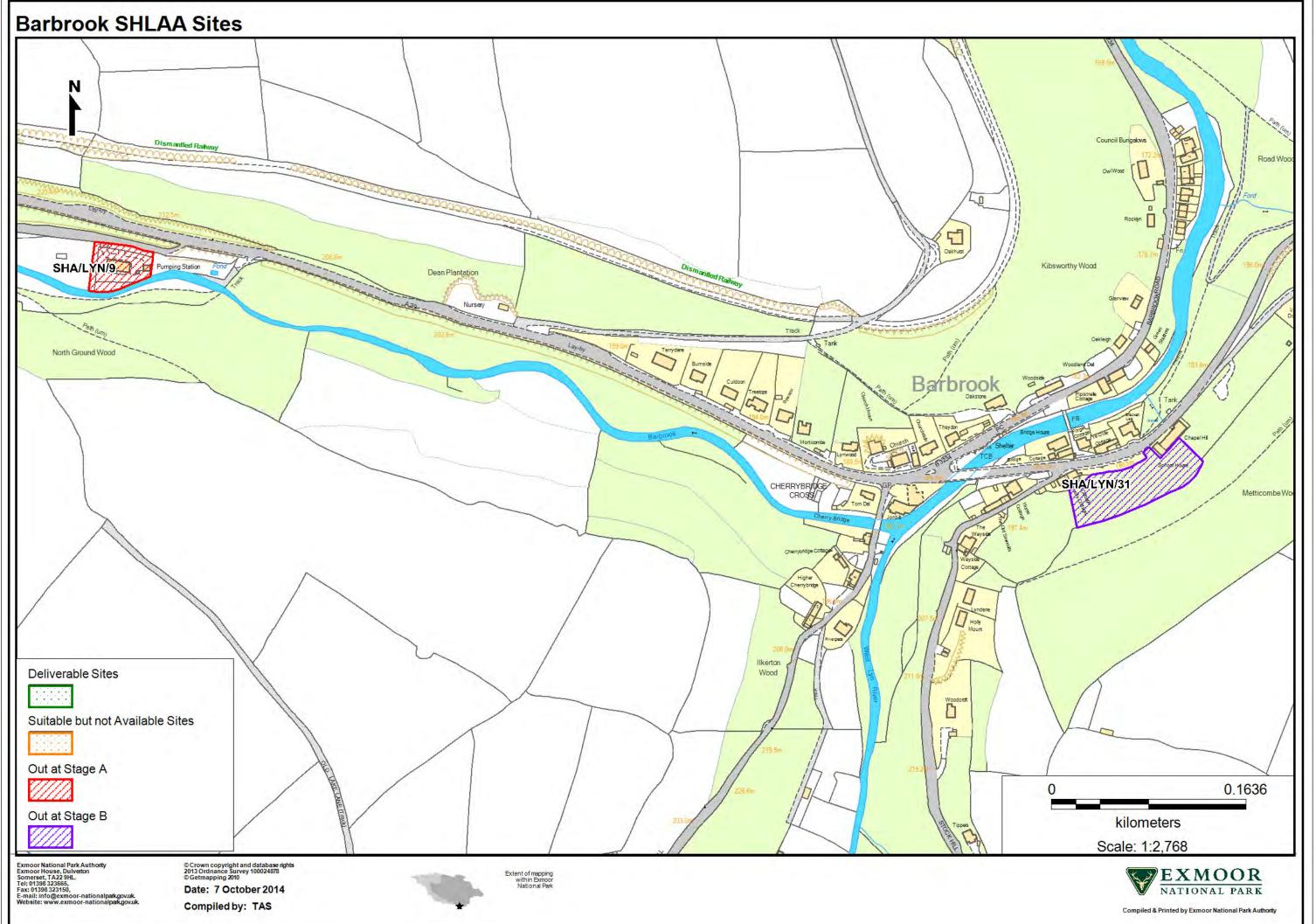


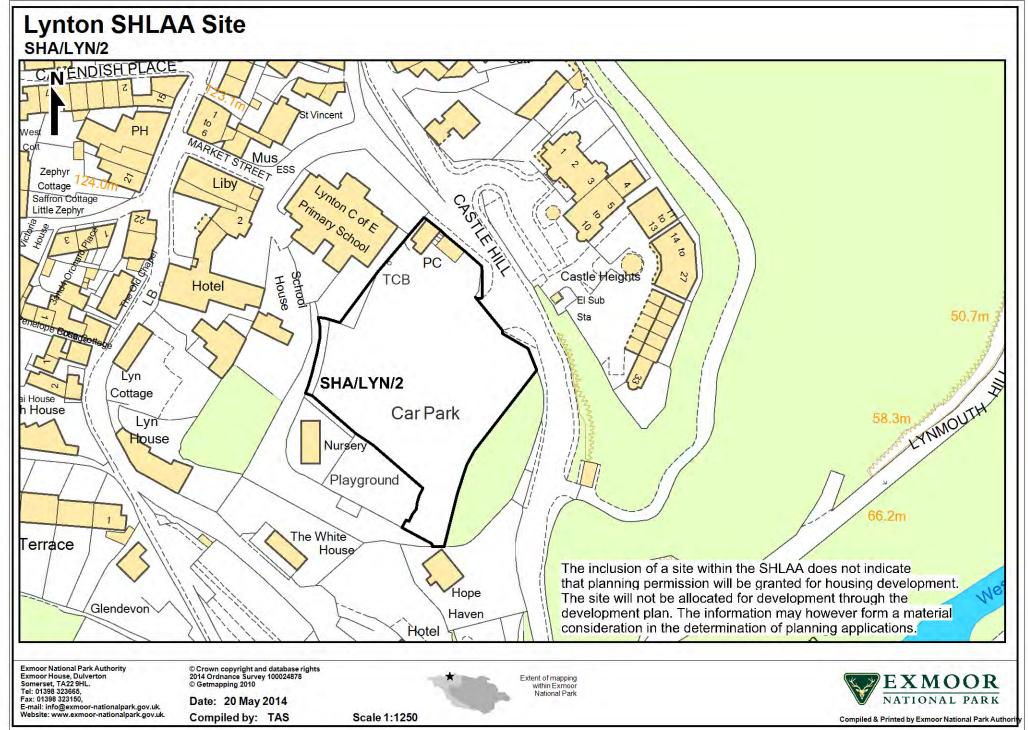


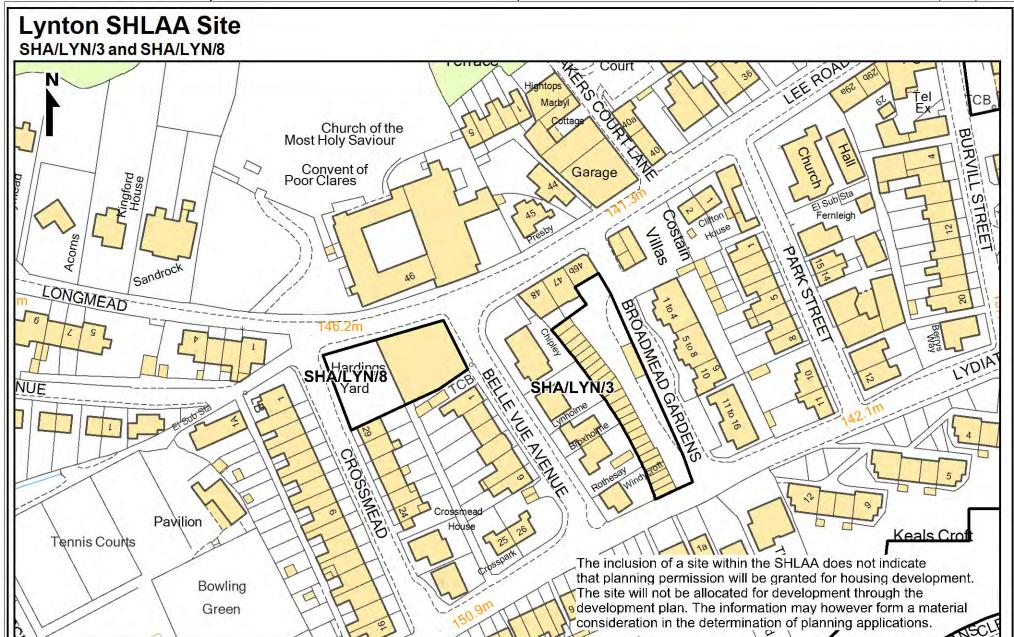
Compiled & Printed by Exmoor National Park Authorit

Luxborough SHLAA Sites SHA/LUX/3 Issues SHA/LUX/3 Baker's Farm 228.4m Nurcott Farm The inclusion of a site within the SHLAA does not indicate **Picot** that planning permission will be granted for housing development. 240.2m Cottage The site will not be allocated for development through the development plan. The information may however form a material Cottage consideration in the determination of planning applications. Exmoor National Park Authority Exmoor House, Dulverton Somerset, TA22 9HL. Tel: 01398 323665, © Crown copyright and database rights 2014 Ordnance Survey 100024878 © Getmapping 2010 Extent of mapping Fax: 01398 323150, Date: 18 May 2014 Scale 1:1250 E-mail: info@exmoor-nationalpark.gov.uk. Website: www.exmoor-nationalpark.gov.uk. Compiled by: TAS









Exmoor National Park Authority
Exmoor House, Dulverton
Somerset, TA22 9HL.
Tel: 01398 323665,
Fax: 01398 323160,
E-mail: info@exmoor-nationalpark.gov.uk.

Website: www.exmoor-nationalpark.gov.uk.

© Crown copyright and database rights 2014 Ordnance Survey 100024878 © Getmapping 2010

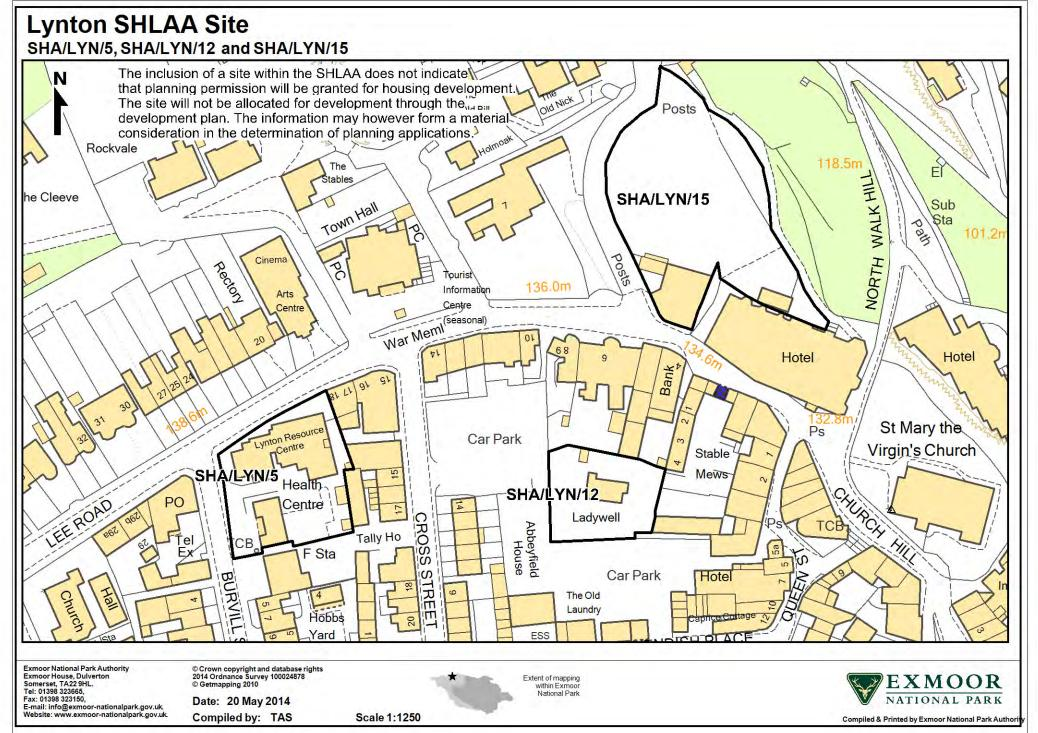
Date: 20 May 2014 Compiled by: TAS

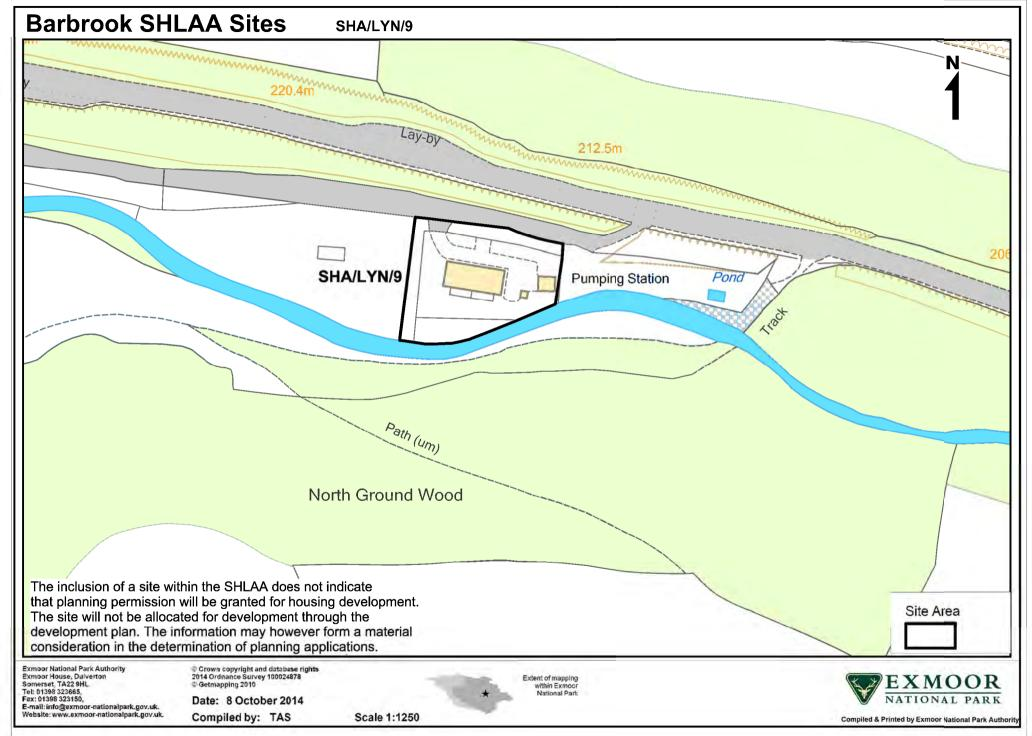
Scale 1:1250

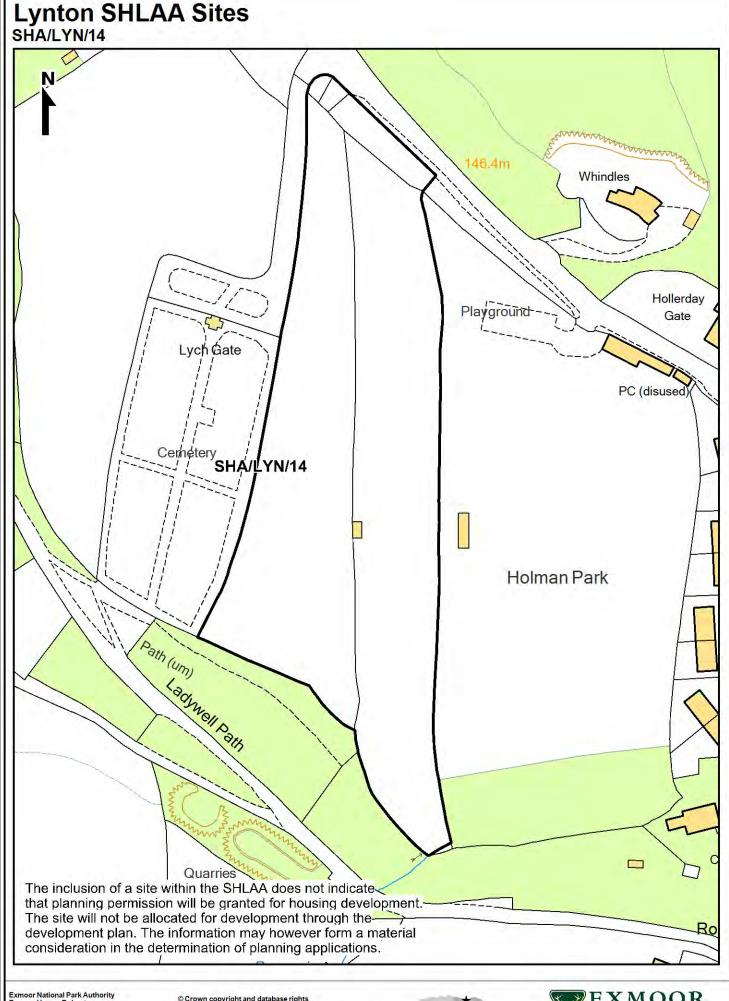




Compiled & Printed by Exmoor National Park Authori







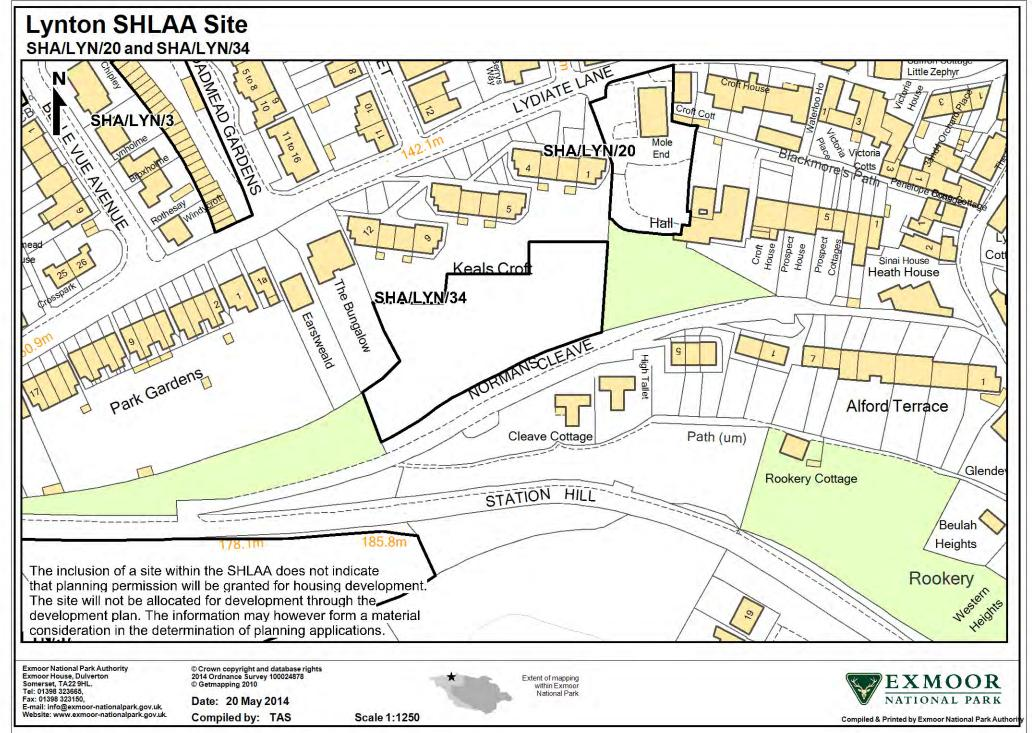
Exmoor National Park Authority Exmoor House, Dulverton Somerset, TA22 9HL. Tel: 01398 323665, Fax: 01398 323150, E-mall: info@exmoor-nationalpark.gov.uk Website: www.exmoor-nationalpark.gov.uk

© Crown copyright and database rights 2014 Ordnance Survey 100024878 © Getmapping 2010

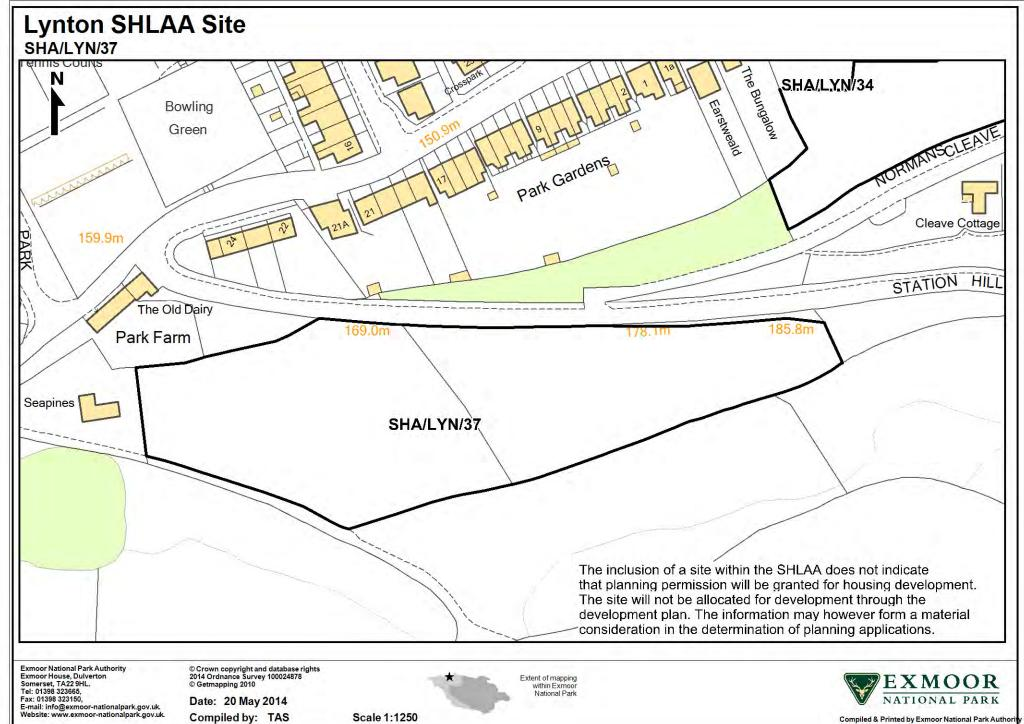
Date: 19 May 2014 Compiled by: TAS Extent of mapping within Exmoor National Park

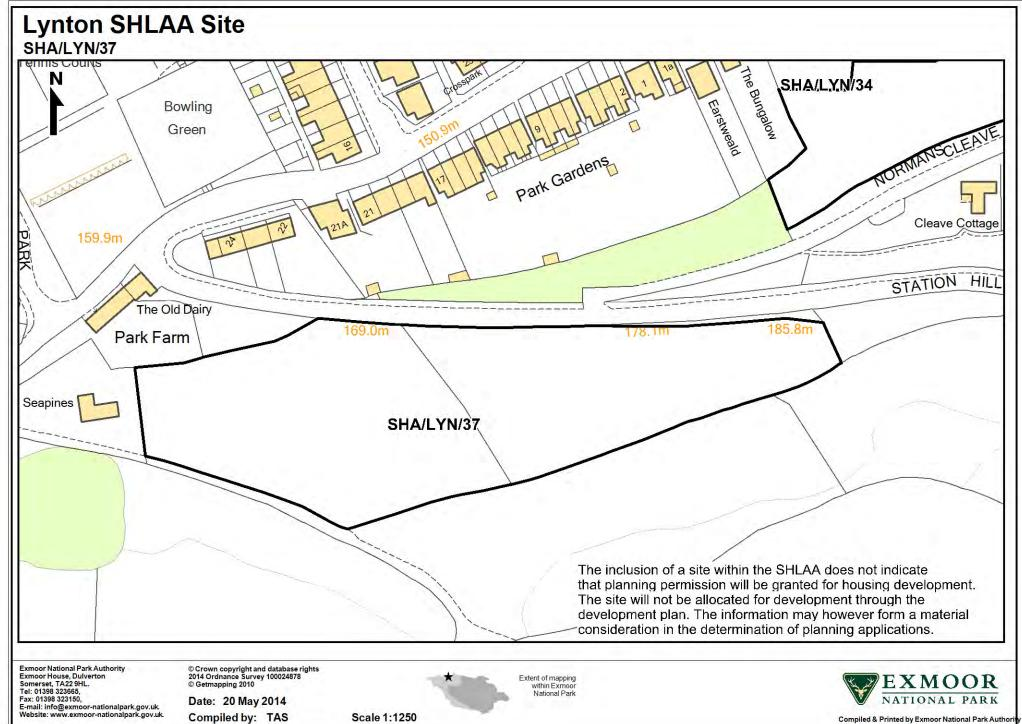


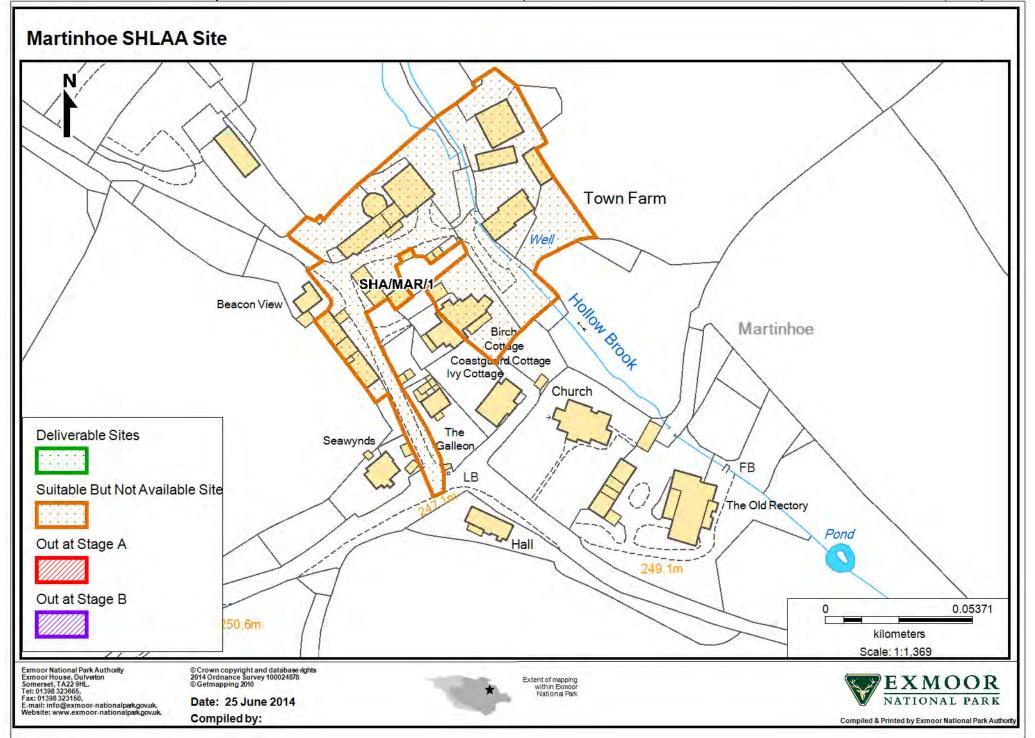
Compiled & Printed by Exmoor National Park Authority



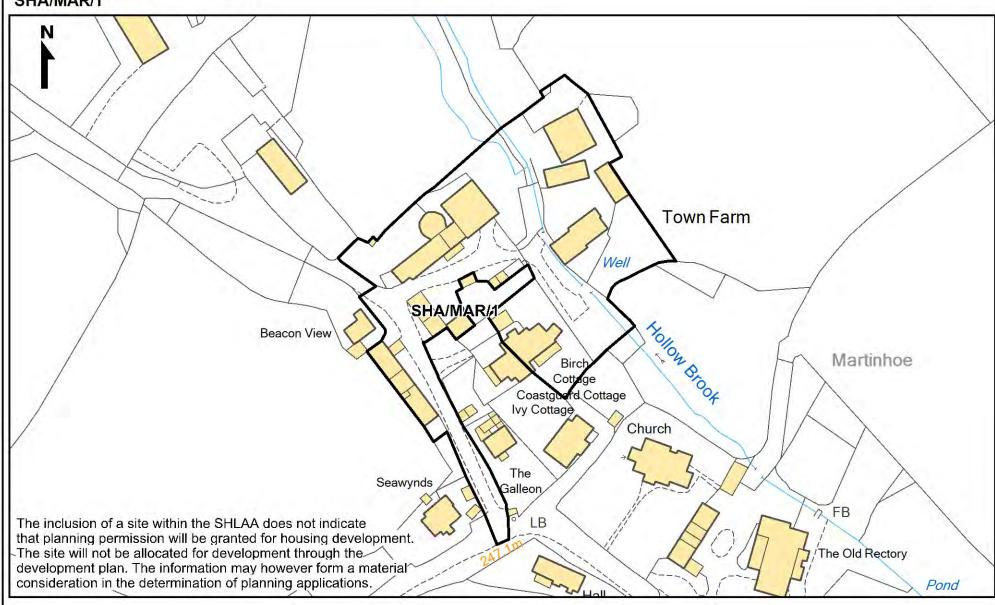
Barbrook SHLAA Site SHA/LYN/31 **Pipistrelle** Cottage Tank Bracken FB Lea Theydon Forge Bridge House Cottage Ye Olde Chapel Hill Shelter Cottage Bridge School House SHA/LYN/31 Metticombe Wood The 197.4m Wayside The inclusion of a site within the SHLAA does not indicate Wayside that planning permission will be granted for housing development. Cottage The site will not be allocated for development through the development plan. The information may however form a material consideration in the determination of planning applications. Exmoor National Park Authority Exmoor House, Dulverton Somerset, TA22 9HL. Tel: 01398 323665, © Crown copyright and database rights 2014 Ordnance Survey 100024878 © Getmapping 2010 Extent of mapping Fax: 01398 323150, Date: 20 May 2014 E-mail: info@exmoor-nationalpark.gov.uk. Website: www.exmoor-nationalpark.gov.uk. Compiled by: TAS Scale 1:1250 Compiled & Printed by Exmoor National Park Authori







Martinhoe SHLAA Site SHA/MAR/1



Exmoor National Park Authority
Exmoor House, Dulverton
Somerset, TA 22 9HL.
Tel: 01398 323666,
Fax: 01398 323160,
E-mail: info@exmoor-nationalpark.gov.uk.
Website: www.exmoor-nationalpark.gov.uk.

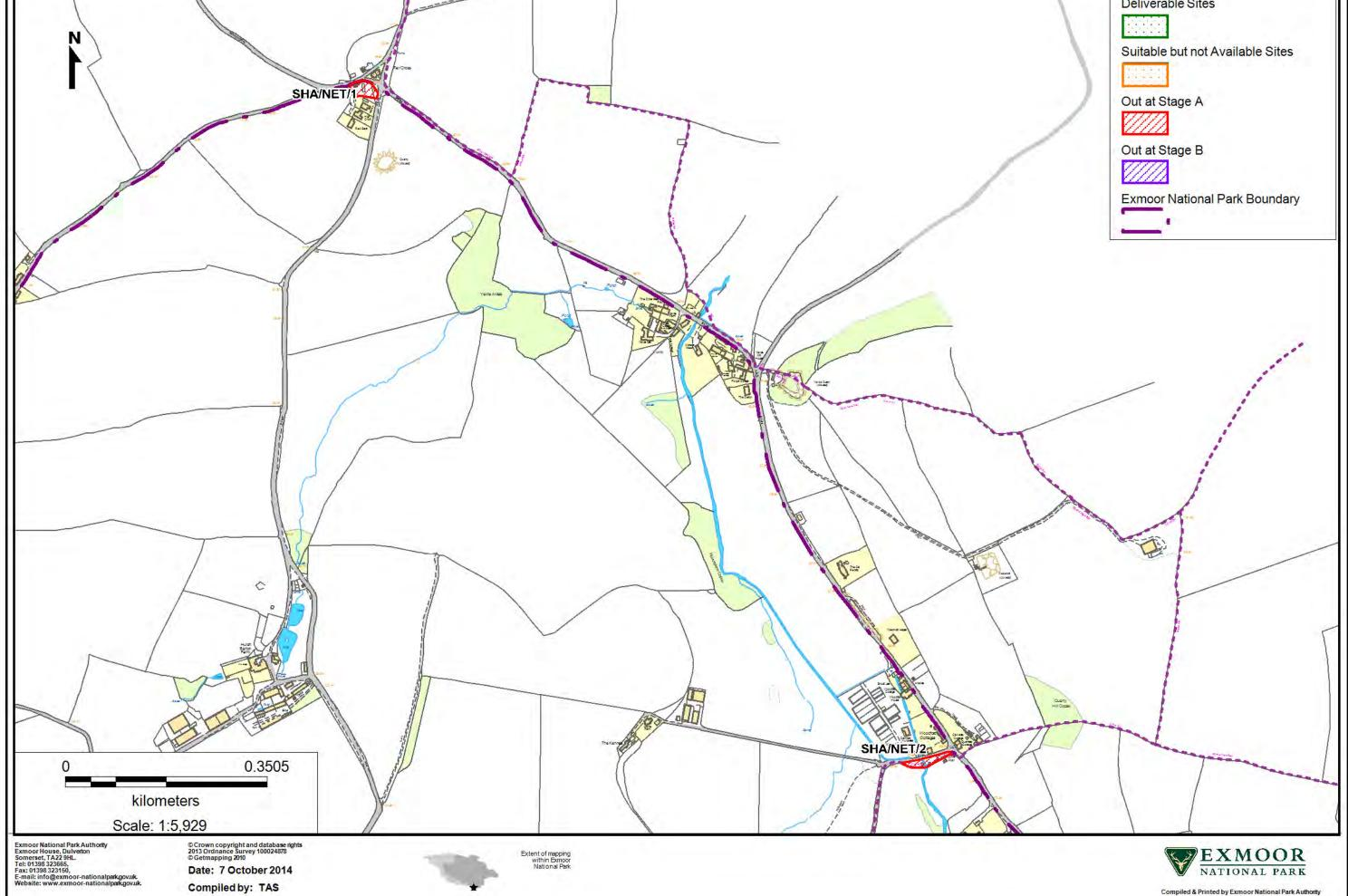
© Crown copyright and database rights 2014 Ordnance Survey 100024878 © Getmapping 2010

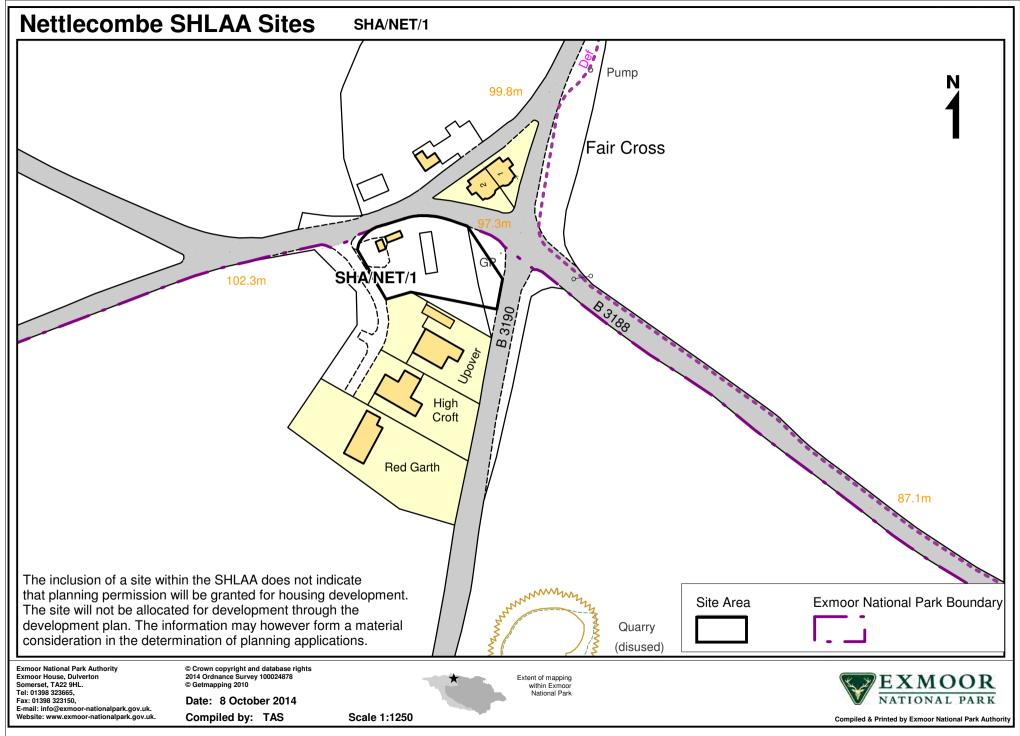
Date: 20 May 2014 Compiled by: TAS -

Scale 1:1250

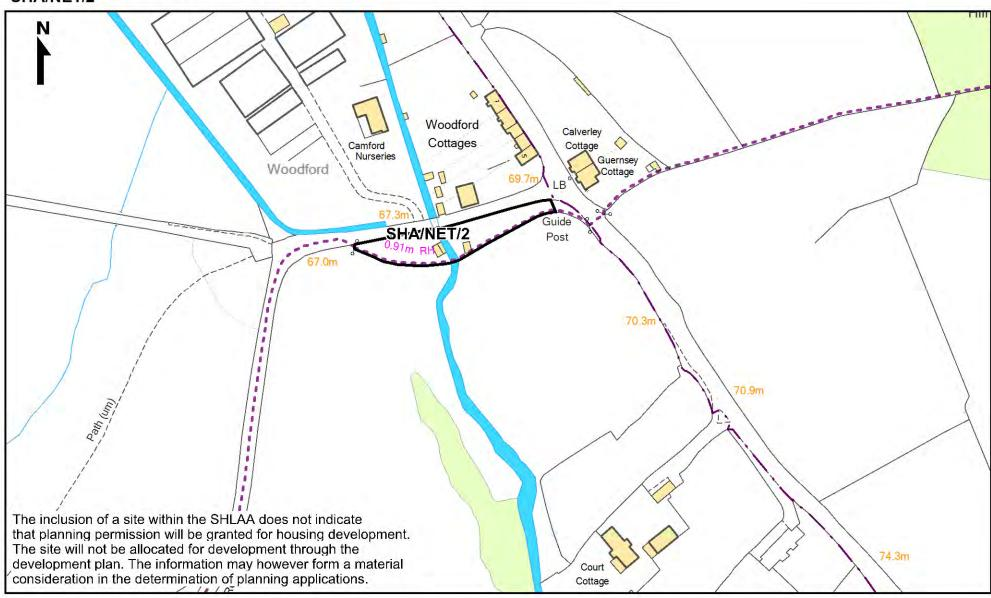
Extent of mapping within Exmoor National Park







Nettlecombe SHLAA Site SHA/NET/2



Exmoor National Park Authority
Exmoor House, Dulverton
Somerset, TA22 9HL.
Tel: 01398 323656,
Fax: 01398 323160,
E-mail: info@exmoor-nationalpark.gov.uk
Website: www.exmoor-nationalpark.gov.uk

© Crown copyright and database rights 2014 Ordnance Survey 100024878 © Getmapping 2010

Date: 20 May 2014 Compiled by: TAS

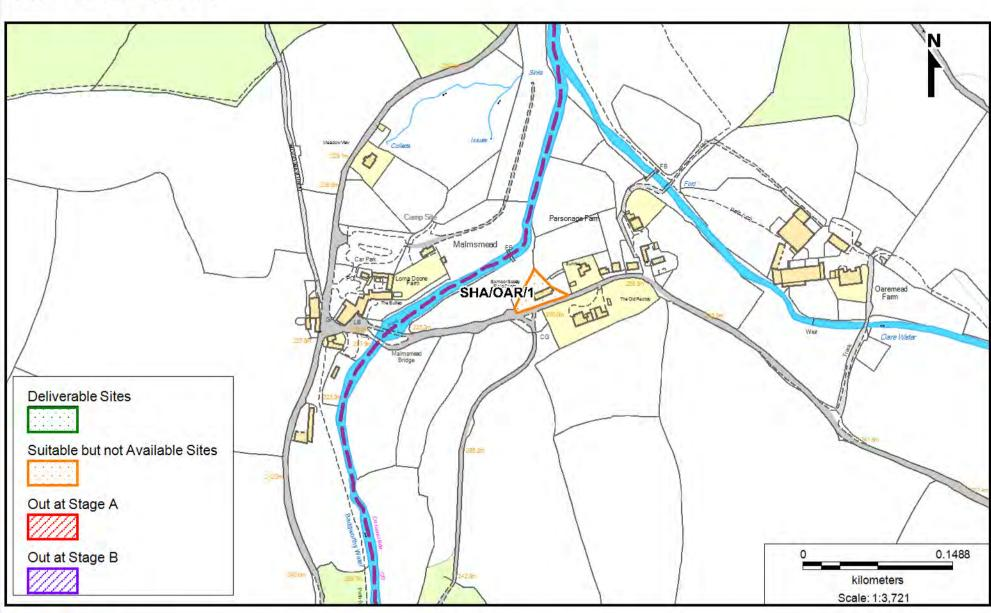


Scale 1:1250

Extent of mapping within Exmoor National Park



Oare SHLAA Sites



Exmoor National Park Authority
Exmoor House, Dulverton
Somerset, TA22 BHL.
Tel: 01398 323665,
Fax: 01398 323150,
E-mail: info@exmoor-nationalparkgovuk.
Website: www.exmoor-nationalparkgovuk.

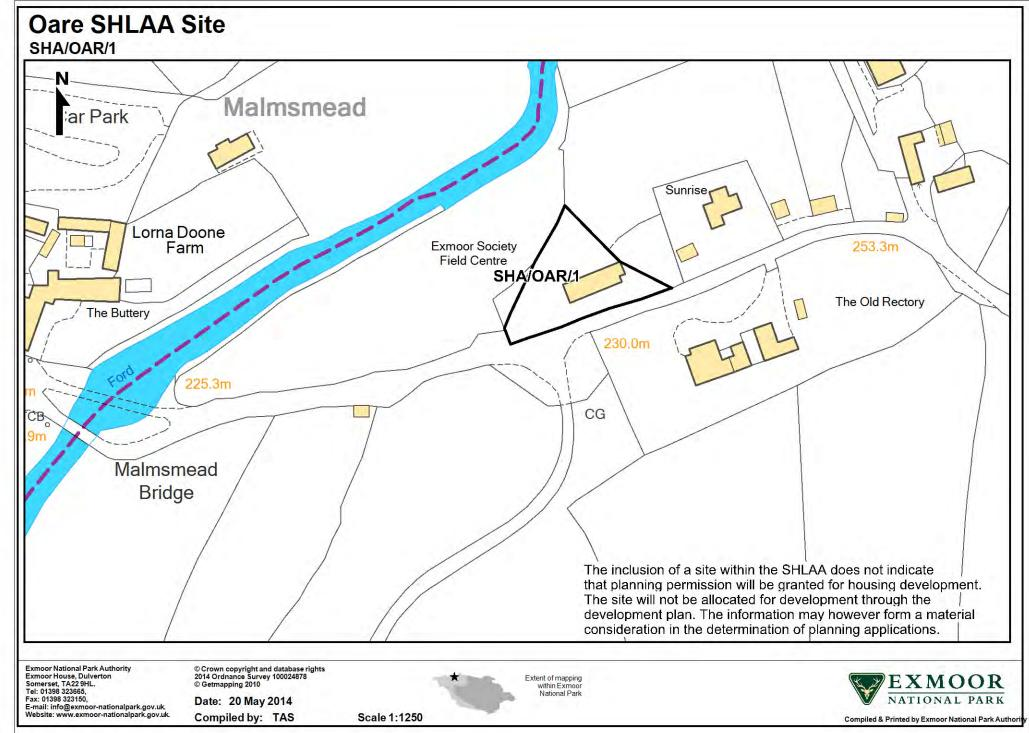
© Crown copyright and database rights 2014 Ordnance Survey 100024878 © Getmapping 2010

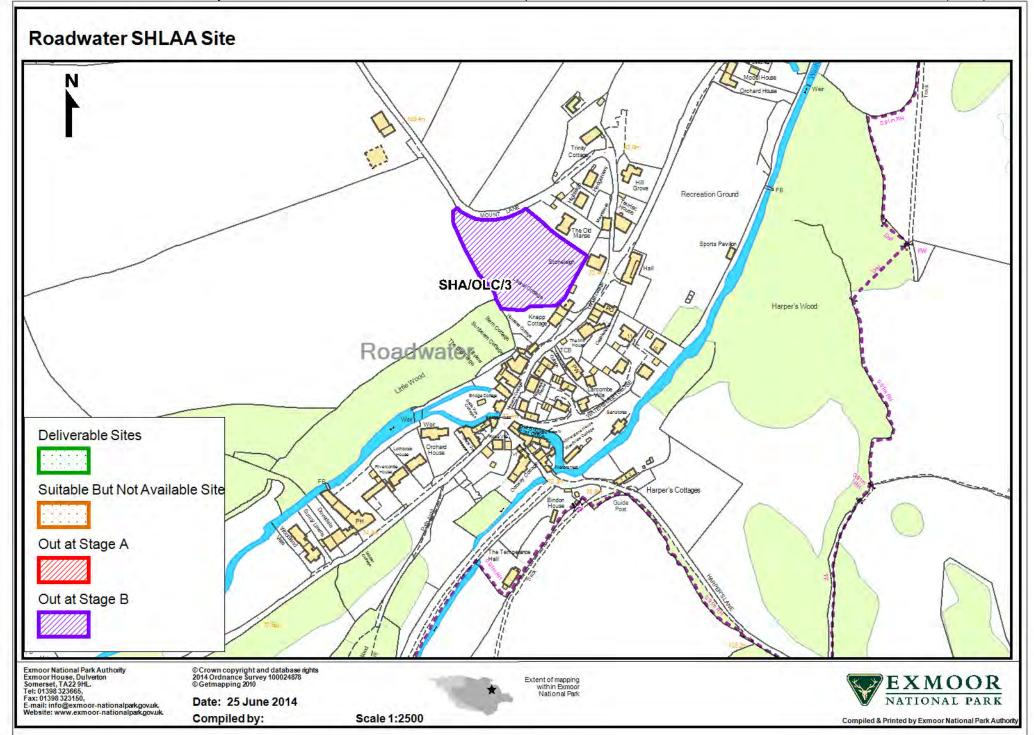
Date: 7 October 2014 Compiled by: TAS

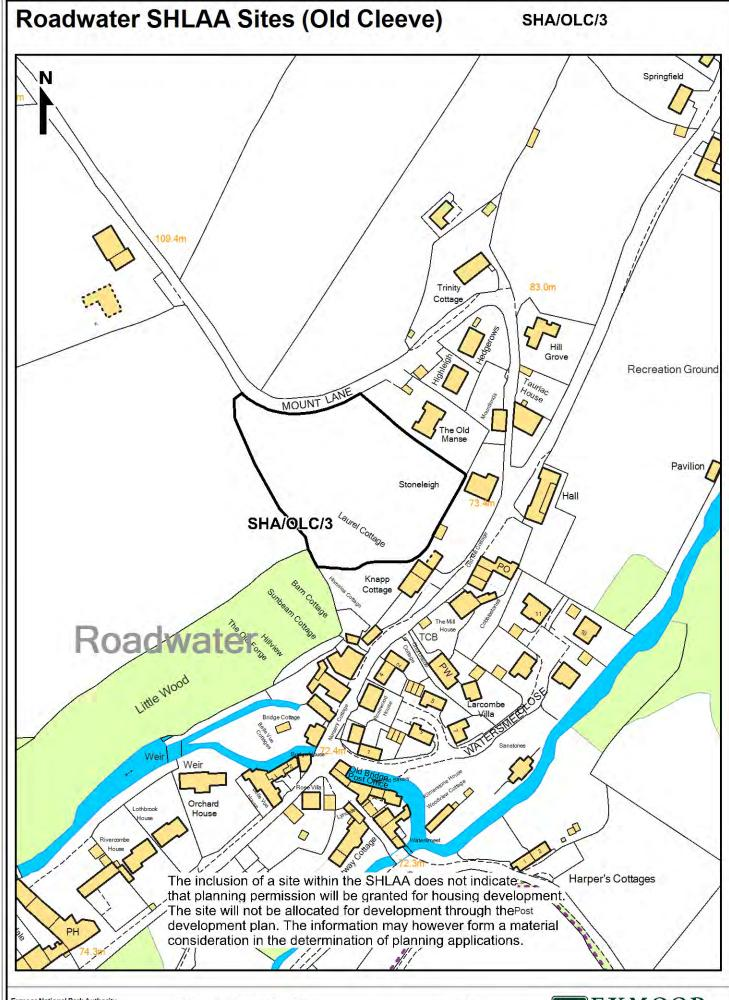


Extent of mapping within Exmoor National Park









Exmoor National Park Authority
Exmoor House, Dulverton
Somerset, TA22 9HL.
Tel: 01398 323665,
Fax: 01398 323150,
E-mail: info@exmoor-nationalpark.gov.uk.
Website: www.exmoor-nationalpark.gov.uk.

© Crown copyright and database rights 2014 Ordnance Survey 100024878 © Getmapping 2010

Date: 18 May 2014 Compiled by: TAS Extent of mapping within Exmoor National Park



